

Table of Contents

Aplicações Úteis

2








Fix Me! This page is not fully translated, yet. Please help completing the translation.
(remove this paragraph once the translation is finished)

Aplicações Úteis



Esta função irá abrir um ecrã com algumas aplicações que, funcionam em conjunto com o c:geo, ou poderão ser utilizadas para melhorar algumas funções do c:geo. Poderá carregar em cada uma das ferramentas para abrir uma página onde poderá obter mais detalhes sobre a mesma e/ou fazer o download da mesma.

| Logótipo | Nome | Descrição |
|---|--|---|
|  | Send to c:geo | O Send to c:geo é uma extensão para o browser no seu computador. Ao navegar no geoaching.com , poderá enviar caches diretamente para o seu smartphone carregando apenas um botão no browser. |
|  | c:geo contacts plugin | Enables you to open a contact card (of your address book) directly from a log entry , so you can more easily ask friends for help. |
|  | Brouter Offline Navigation | BRouter provides offline routing. If it is installed and has the necessary files downloaded, c:geo will automatically show a route to the cache on the normal internal map . |
|  | Pocket Query Creator | Allows easy creation (and download) of Pocket Queries centered on your current position or a point selected from a map. Requires a geocaching.com premium membership. |
|  | Google Translator | If you download translation packages in the Google Translator app, then you can easily translate cache descriptions and log entries in c:geo by a long click on the text (even without an internet connection). |
|  | WhereYouGo | WhereYouGo allows playing and searching geocaches of the type Wherigo. c:geo can automatically trigger the download of cartridges within this app. |

| Logótipo | Nome | Descrição |
|---|--|--|
|  | GPS Status & Toolbox | You can use the radar in this application in conjunction with c:geo. It also offers a lot of other GPS-related information. |
|  | Bluetooth GPS | Allows to use an external GPS receiver to get more precise location data, and you can spare battery of your device.  Please note, that you have to disable the usage of Google Play Services in c:geo settings to use a Bluetooth GPS. |
|  | Barcode Scanner | There are Greasemonkey scripts and websites which enable display of geo codes as bar codes. With this app, c:geo can read such geocodes directly from the screen of your computer. |
|  | Locus | Outdoor navigation app for your phone or tablet. View topographic maps offline, track your route, hunt geocaches, use a voice guide and do even more. |